
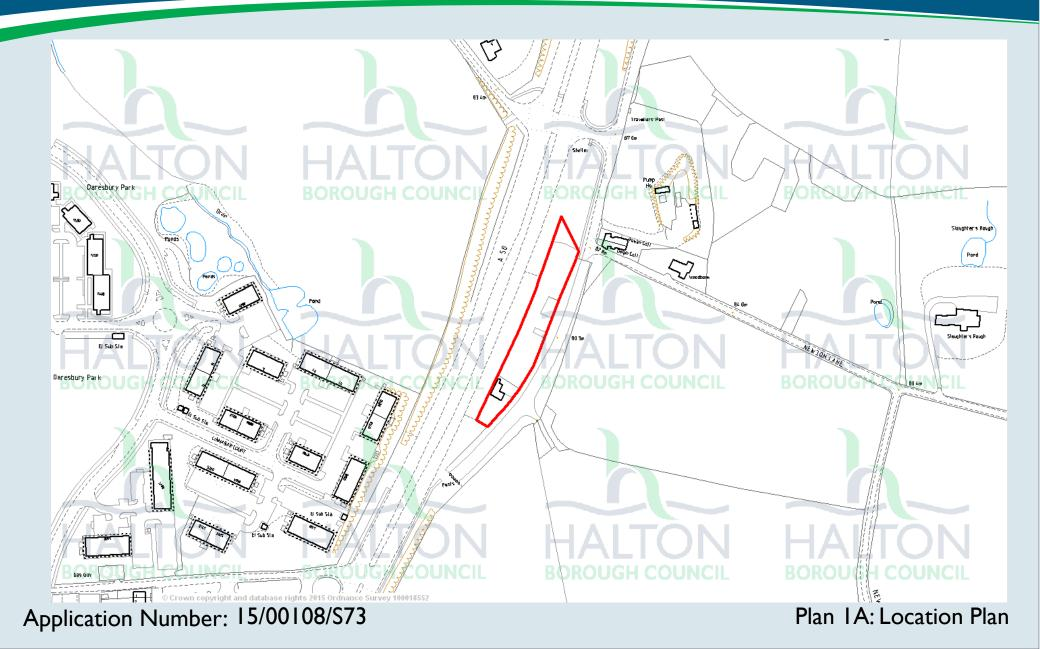


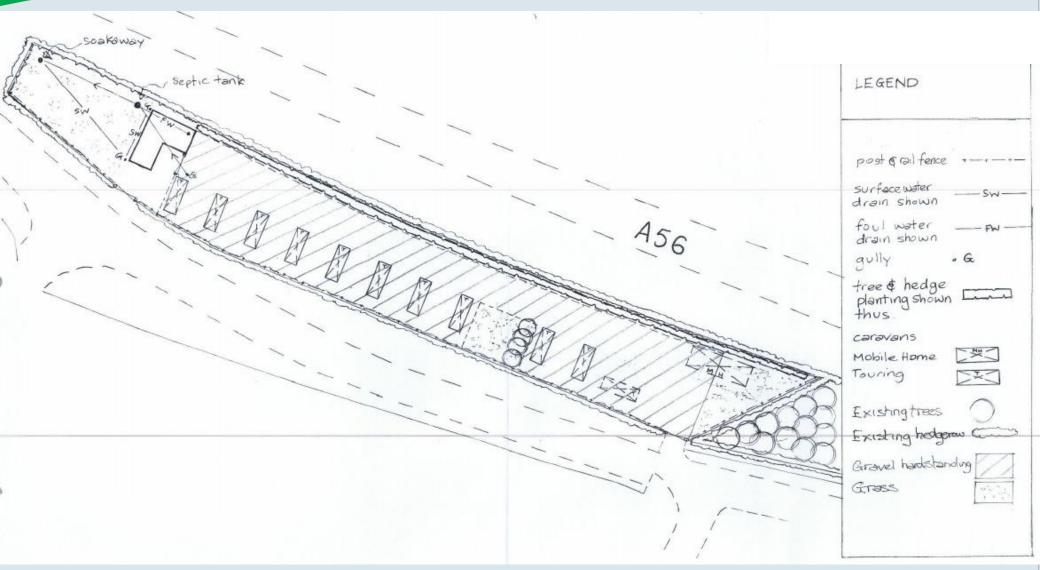
Development Control Committee 8th June 2015











Application Number: 15/00108/S73

Plan I B: Site Layout

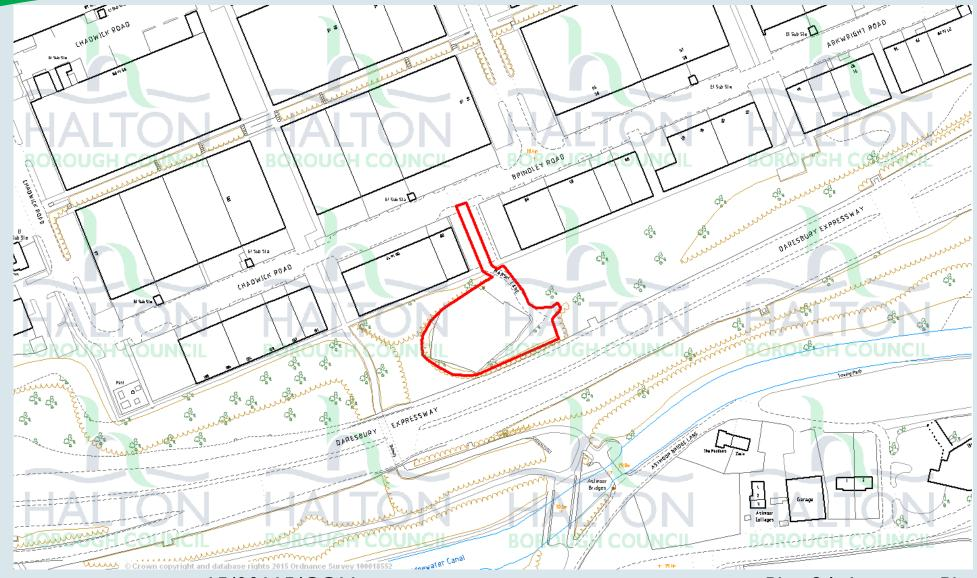




Application Number: 15/00108/S73

Plan IC: Aerial Photograph

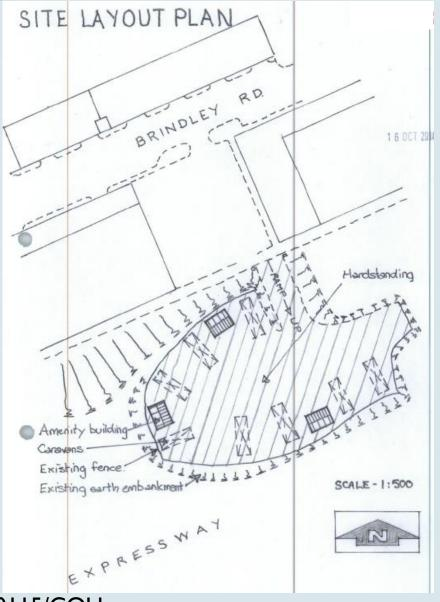




Application Number: 15/00115/COU

Plan 2A: Location Plan

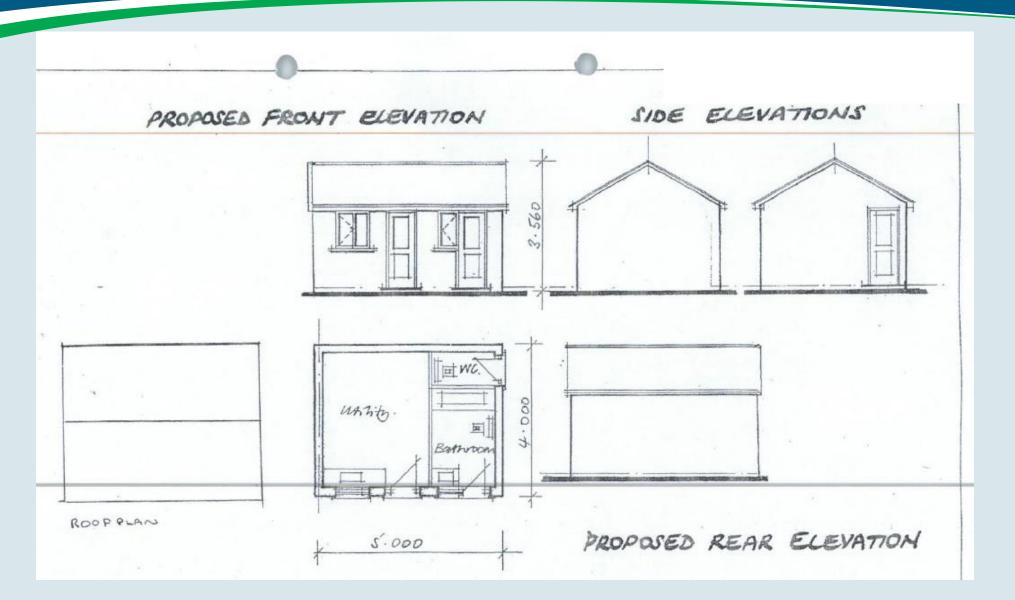




Application Number: 15/00115/COU

Plan 2B: Site Layout






Application Number: 15/00115/COU

Plan 2C: Proposed Elevations

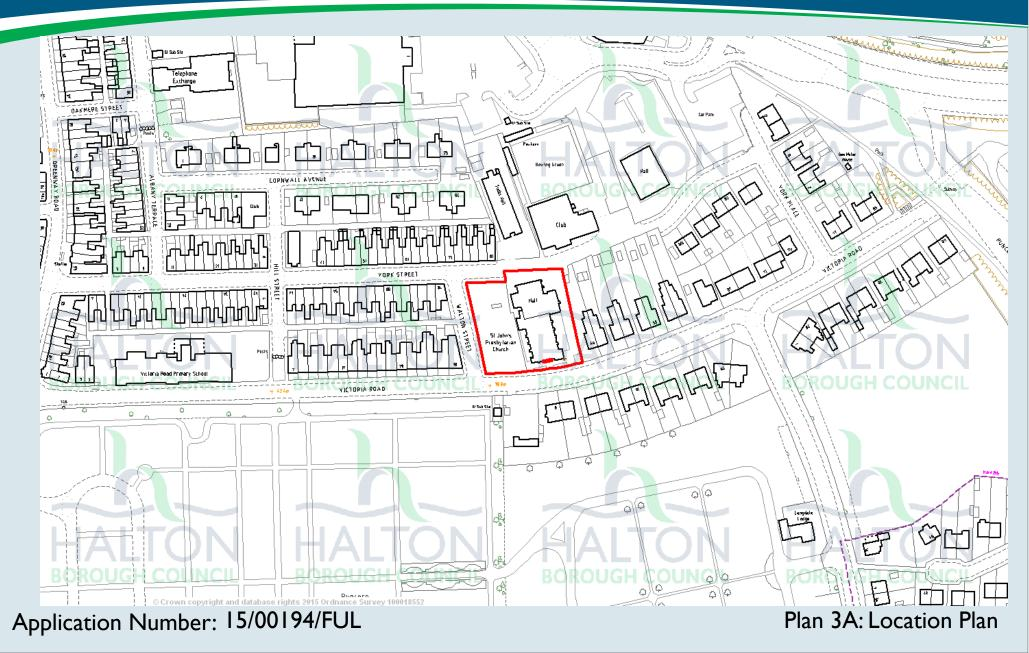




Application Number: 15/00115/COU

Plan 2D: Aerial Photograph









Application Number: 15/00194/FUL

Plan 3B: Site Layout





Application Number: 15/00194/FUL

Plan 3C: Proposed Elevations (1)





Application Number: 15/00194/FUL

Plan 3D: Proposed Elevations (2)





Application Number: 15/00194/FUL

Plan 3E: Aerial Photograph